Govan Partick Bridge Marine Licence Supporting Statement

Govan Partick Bridge

Marine Licence Supporting Statement

Appendix B – Supporting Photographs

September 2020



APPENDIX B SUPPORTING PHOTOGRAPHS

Govan Partick Bridge Marine License Supporting Statement Appendix B – Supporting Photographs

APPENDIX B SUPPORTING PHOTOGRAPHS




Photo 1 – View north along line of proposed bridge to north landing at Pointhouse Quay



Photo 2 – View south along line of proposed bridge to south landing at Water Row, Govan




Photo 3 – View east (upstream) at proposed bridge location



Photo 4 – View west (downstream) at proposed bridge location



Photo 5 – Location of proposed Pointhouse Quay Extension – Bridge north Landing - Looking north



Photo 6 – Location of proposed Pointhouse Quay Extension – Bridge north Landing - Looking east



Photo 7 – Pointhouse Quay Slipway at location of proposed Pointhouse Quay Extension




Photo 8 – Pointhouse Quay Slipway at location of proposed Pointhouse Quay Extension



Photo 9 – Location of proposed Pointhouse Quay Extension – Looking south



Photo 10 – Proposed south landing - Govan Ferry Inlet, Water Row – Looking south



Photo 11 – Proposed south landing - Govan Ferry Inlet, Water Row – Looking south




Photo 12 – Proposed south landing - Govan Ferry Inlet, Water Row – Looking west (downstream)



Photo 13 – Proposed Layby Berth – Merkland Quay - Looking west (downstream)




Photo 14 – Proposed Layby Berth – Merkland Quay - Looking east (upstream)

Govan Partick Bridge

Marine Licence Supporting Statement

Appendix C – Consultation Correspondence

Appendix D - Preliminary Ecological Appraisal

Appendix E – Marine Noise Registry

Appendix F – PAC Report

September 2020

