### Photo Schedule - A83 North of Inveraray Sea Wall



Ch.0 Looking North (away from scheme extents)

Ch.0 Looking South (towards scheme extents)



Ch.20



# Ch.20 Looking North



Ch.35



### Ch.35 Looking North



### Ch.46 to Ch.80 - Potential access spoint



Ch.46 to Ch.80 Looking North - Potential access spoint



Ch.97 - Box culvert 1.1m L x 0.7m W



#### Ch.120



Ch.120 Looking North



Ch.136



### Ch.144 - Minor voiding and start of concrete toe



Ch.144 - Start of concrete toe



Ch.150 - Minor voiding above concrete toe



### Ch.150 Looking North - minor voiding




#### Ch.155 - End of concrete toe



Ch.170 - Showing three localised areas where wall has collapsed



Ch.170 - Wall collapse (No.1)











Ch.170 Wall collapse (No.1) - Looking North














Ch.180 Wall collapse (No.2) - Looking North



Ch.180 Wall collapse (No.2) - View from Verge






Ch.180 Wall collapse (No.2) - Looking North (collapse 1 also shown)



















Ch.180 Wall collapse (No.3) - looking North
































## Ch.185 Minor voiding



### Ch.185 Minor voiding



# Ch.194 - Looking North (showing all three collapses)



Ch.195

