





BERWICK BANK WIND FARM OFFSHORE SCOPING REPORT

APPENDIX 14.1: SEASCAPE, LANDSCAPE AND VISUAL RESOURCES – WIRELINES ADDENDUM

Offshore Scoping Report
- Appendix 14.1
Rev01
04 November 2021







Document Status						
Version	Purpose of Document	Authored by	Reviewed by	Approved by	Review Date	
Rev01	Final	Shona Guinan	Lizy Gardner	Lizy Gardner	04/11/2021	

Approval for Issue

Prepared by:

RPS

Prepared for: SSE Renewables

Checked by: Accepted by: Approved by:

© Copyright RPS Group Plc. All rights reserved.

The report has been prepared for the exclusive use of our client.

The report has been compiled using the resources agreed with the client and in accordance with the scope of work agreed with the client. No liability is accepted by RPS for any use of this report, other than the purpose for which it was prepared. The report does not account for any changes relating to the subject matter of the report, or any legislative or regulatory changes that have occurred since the report was produced and that may affect the report. RPS does not accept any responsibility or liability for loss whatsoever to any third party caused by, related to or arising out of any use or reliance on the report.

RPS accepts no responsibility for any documents or information supplied to RPS by others and no legal liability arising from the use by others of opinions or data contained in this report. It is expressly stated that no independent verification of any documents or information supplied by others has been made.

RPS has used reasonable skill, care and diligence in compiling this report and no warranty is provided as to the report's accuracy.





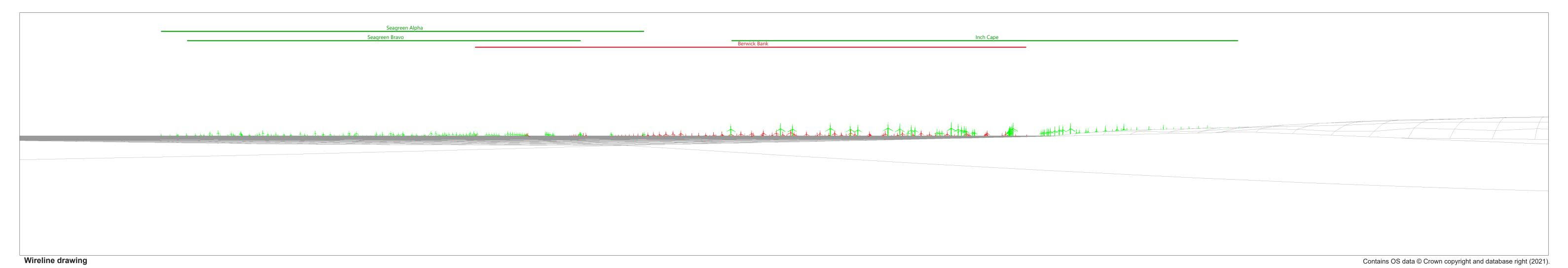


1. INTRODUCTION

1. This Addendum to Appendix 14 of the Berwick Bank Offshore Scoping Report provides the wirelines developed to support the Seascape, Landscape and Visual Resources section. The wireline visualisations illustrate the Proposed Development from each of the viewpoints listed in Apx. Table 14. 4.

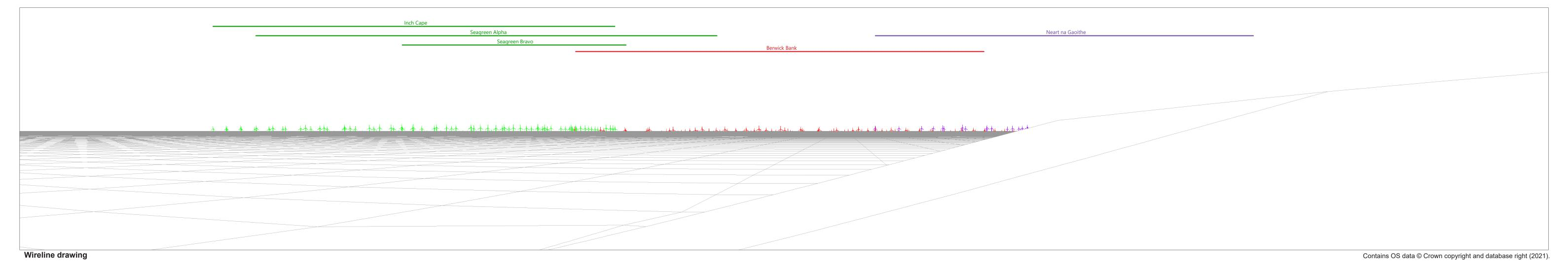
Seagreen Alpha Seagreen Bravo Berwick Bank	Neart na Gaoithe Inch Cape
TII AAAAATIA II AAAAAAAAAAAAAAAAAAAAAAA	
Wireline drawing	Contains OS data © Crown copyright and database right (2021).

Location grid reference: 379776 E 767094 N Paper size: 841mm x 297mm (half A1)
Direction of view: 145° Corrected print image size: 820mm x 130mm
Horizontal field of view: 90° (cylindrical projection)
Distance: 90° (cylindrical projection)
42.4 km



Location grid reference: 372575 E 757916 N Paper size: 841mm x 297mm (hard prize print image size) 820mm x 130mm Principal distance: 90° (cylindrical projection) Principal distance: 522mm

841mm x 297mm (half A1)

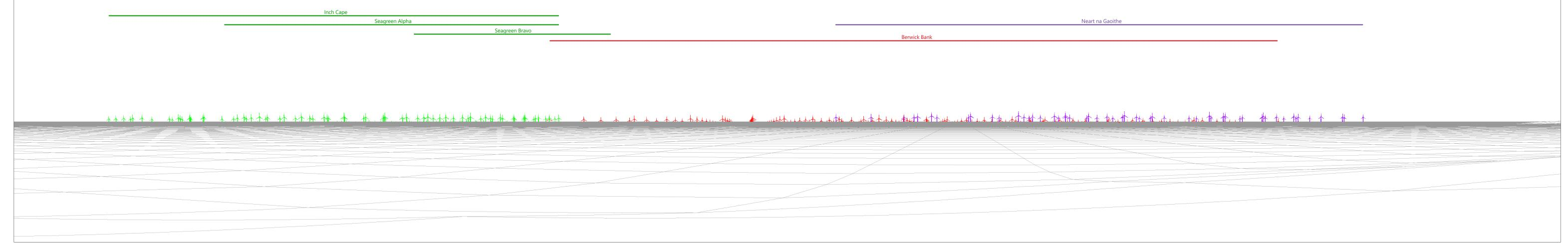


Direction of view:
Horizontal field of view:
Distance:

351465 E 716669 N
Paper size:
841mm x 297mm (half A1)
Corrected print image size:
820mm x 130mm
Principal distance:
522mm

Notes:
- © Crown copyright 2019. All rights reserved. Ordnance Survey licence number 100050155
- 100% Enlargement

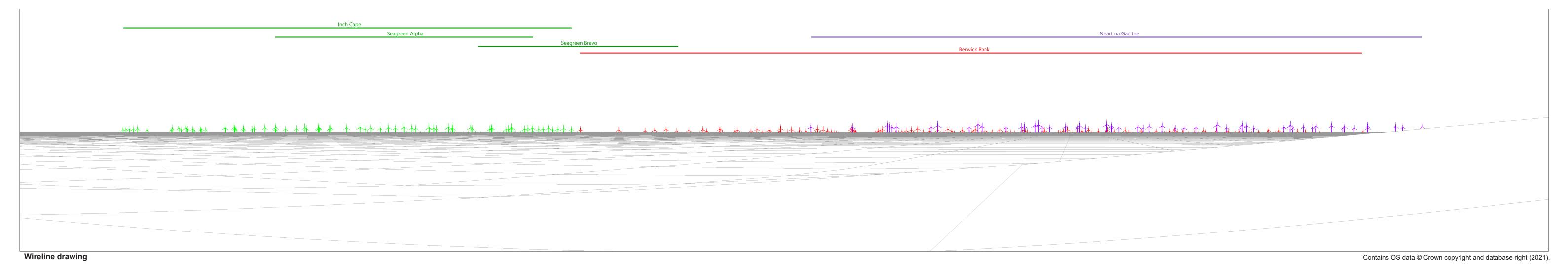
Viewpoint 3. St Andrews Cathedral BERWICK BANK WIND FARM SCOPING REPORT



Contains OS data © Crown copyright and database right (2021).

Location grid reference: 360101 E 712473 N Paper size: 841mm x 297mm (h Corrected print image size: 820mm x 130mm Principal distance: 522mm Principal distance: 522mm

841mm x 297mm (half A1)



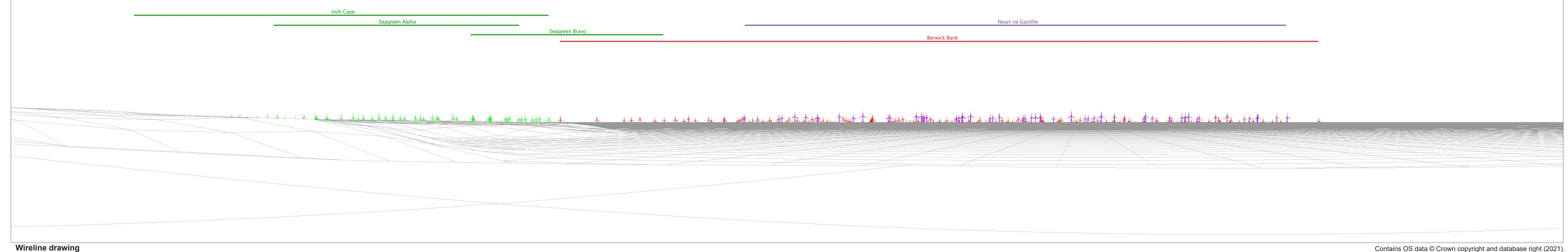
Horizontal field of view: 73° Corrected print image size: 841mm x 297mm (I Corrected print image size: 820mm x 130mm Principal distance: 522mm

Distance: 37.5 km

841mm x 297mm (half A1)

Notes:
- © Crown copyright 2019. All rights reserved. Ordnance Survey licence number 100050155 - 100% Enlargement

Viewpoint 5. Fife Ness BERWICK BANK WIND FARM SCOPING REPORT



Contains OS data © Crown copyright and database right (2021).

Direction of view: 73° Paper size: 841mm x 297mm (h Corrected print image size: 820mm x 130mm Fincipal distance: 90° (cylindrical projection) Distance: 41 km

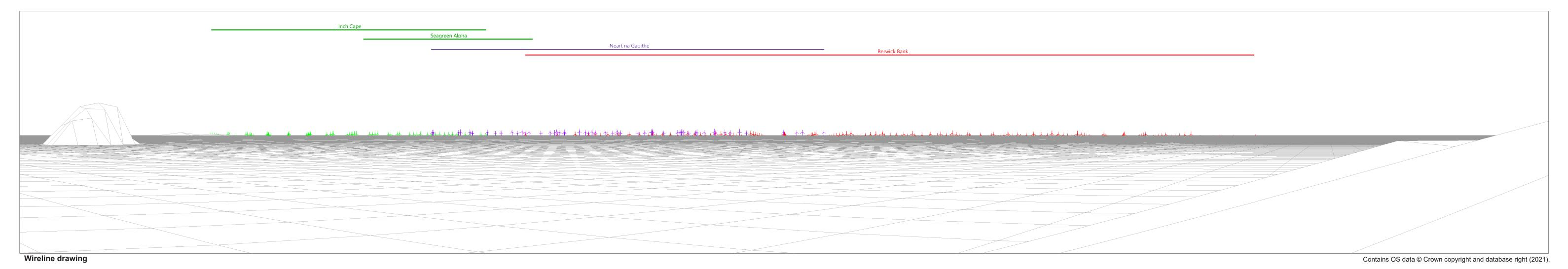
841mm x 297mm (half A1)

Notes:
- © Crown copyright 2019. All rights reserved. Ordnance Survey licence number 100050155
- 100% Enlargement

Viewpoint 6. Crail BERWICK BANK WIND FARM SCOPING REPORT

Inch Cape	Neart na Gaoithe		
Seagreen Alpha	Seagreen Bravo	Berwick Bank	
	and the state of t		
## ↑ ## ## ## ## \\ \ \ \ \ \ \ \ \ \ \ \ \			

Contains OS data © Crown copyright and database right (2021).

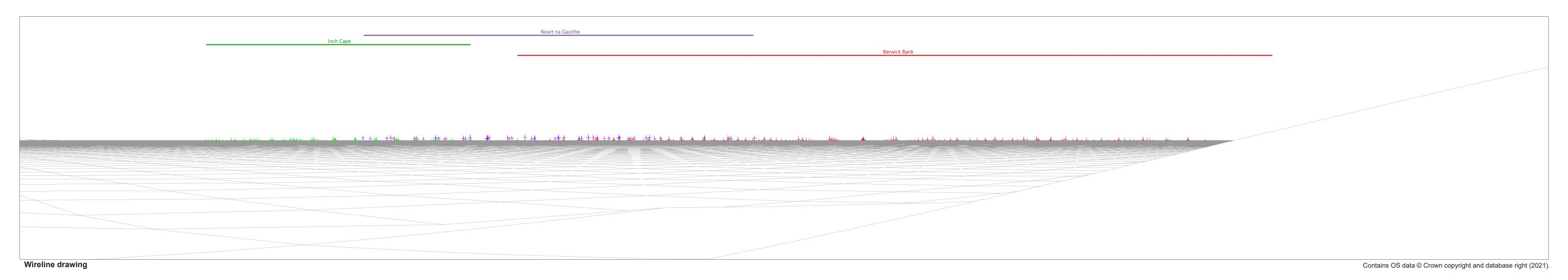


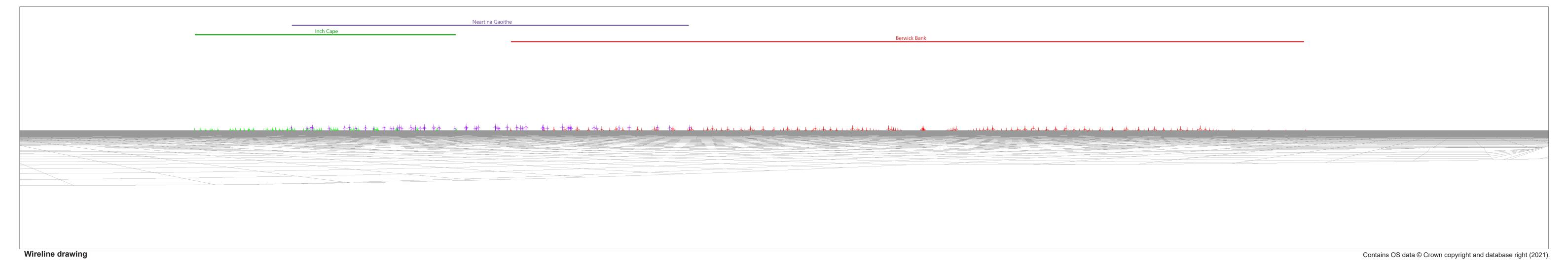
Location grid reference: 359489 E 685008 N Paper size: 841mm x 297mm (half A1)

Direction of view: 58° Corrected print image size: 820mm x 130mm

Principal distance: 522mm

52.5 km





Horizontal field of view: 50° (cylindrical projection)
Distance: 48.6 km

Paper size: 841mm x 297mm (h. Corrected print image size: 820mm x 130mm 522mm

Principal distance: 522mm

841mm x 297mm (half A1)

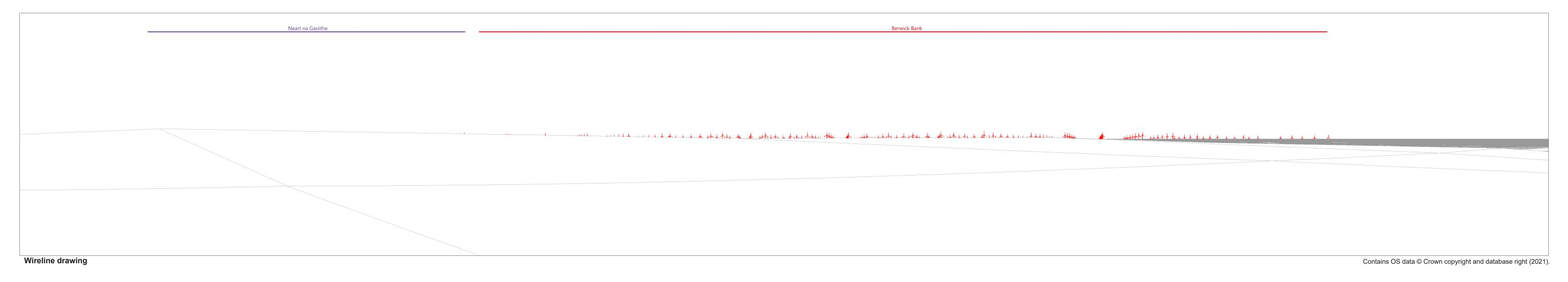
Inch Cape Wireline drawing Contains OS data © Crown copyright and database right (2021).

Location grid reference: 373665 E 675442 N Paper size: 841mm x 297mm (har Direction of view: 45° Corrected print image size: 820mm x 130mm Principal distance: 522mm

Distance: 44.9 km

841mm x 297mm (half A1)
size: 820mm x 130mm
522mm

Notes:
- © Crown copyright 2019. All rights reserved. Ordnance Survey licence number 100050155
- 100% Enlargement



Horizontal field of view: 40° Corrected print image size: 841mm x 297mm (the Corrected print image size: 820mm x 130mm and 130mm)

Principal distance: 522mm

44 km


841mm x 297mm (half A1)

Neart na Gaoithe	Seagreen Alpha		
Inch Cape		Seagreen Bravo	Berwick Bank
			Del Wick Balik
	ar a company of the c	and the second of the second o	The first transfer and control of the first of a first or a Later of the control
		· · · · · · · · · · · · · · · · · · ·	
Wireline drawing			Contains OS data © Crown copyright and database

Location grid reference: 386244 E 670592 N Paper size: 841mm x 297mm (half A1)
Direction of view: 30° Corrected print image size: 820mm x 130mm
Horizontal field of view: 90° (cylindrical projection)
Distance: 386244 E 670592 N Paper size: 841mm x 297mm (half A1)
820mm x 130mm
522mm

Notes:
- © Crown copyright 2019. All rights reserved. Ordnance Survey licence number 100050155
- 100% Enlargement

Viewpoint 13. Fast Castle BERWICK BANK WIND FARM SCOPING REPORT



Contains OS data © Crown copyright and database right (2021).

Location grid reference: 389289 E 669008 N Direction of view: 26.5° Direction of view: 26.5° Corrected print image size: 820mm x 130mm

Horizontal field of view: 90° (cylindrical projection)

Distance: 522mm 37.2 km

841mm x 297mm (half A1)


Notes:
- © Crown copyright 2019. All rights reserved. Ordnance Survey licence number 100050155
- 100% Enlargement

Viewpoint 14. Tun Law BERWICK BANK WIND FARM SCOPING REPORT

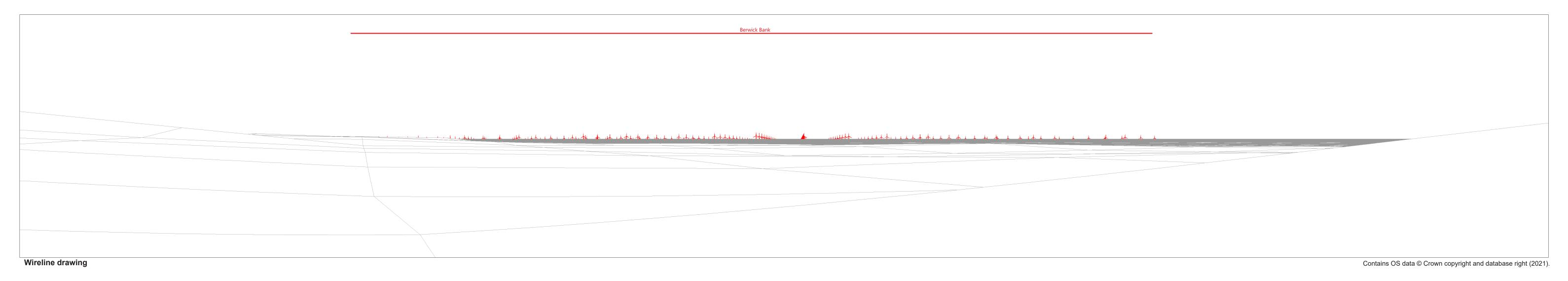
Neart na Gaoithe	Seagreen Alpha
Inch Cape	Seagreen Bravo
	Berwick Bank

Contains OS data © Crown copyright and database right (2021).

Location grid reference: 391254 E 669170 N Paper size: 841mm x 297mm (half A1)
Direction of view: 25° Corrected print image size: 820mm x 130mm
Horizontal field of view: 90° (cylindrical projection)
Distance: 391254 E 669170 N Paper size: 841mm x 297mm (half A1)
Corrected print image size: 820mm x 130mm
Frincipal distance: 522mm
Notes:
- © Crown copyright 2019. All rights reserved. Ordnance Survey licence number 100050155
- 100% Enlargement



Contains OS data © Crown copyright and database right (2021).



Location grid reference: 400149 E 653034 N
Direction of view: 25°
Corrected print image size: 841mm x 297mm (half A1)
Direction of view: 25°
Horizontal field of view: 90° (cylindrical projection)
Distance: 90° (cylindrical projection)
43.8 km

Paper size: 841mm x 297mm (half A1)
Rotes: - © Crown copyright 2019. All rights reserved. Ordnance Survey licence number 100050155
- 100% Enlargement

Neart na Gaoithe Berwick Bank

Location grid reference: 403069 E 648151 N Paper size: 841mm x 297mm (half A1)

Direction of view: 10° Corrected print image size: 820mm x 130mm

Horizontal field of view: 90° (cylindrical projection)


Distance: 47.3 km

Wireline drawing

Notes:
- © Crown copyright 2019. All rights reserved. Ordnance Survey licence number 100050155
- 100% Enlargement

Viewpoint 18. Cocklawburn Beach BERWICK BANK WIND FARM SCOPING REPORT

Contains OS data © Crown copyright and database right (2021).



Location grid reference: 413801 E 642315 N Paper size: 841mm x 297mm (half A1)
Direction of view: 10° Corrected print image size: 820mm x 130mm
Horizontal field of view: 90° (cylindrical projection)
Distance: 51 km

Notes:
- © Crown copyright 2019. All rights reserved. Ordnance Survey licence number 100050155
- 100% Enlargement

Berwick Bank Wireline drawing Contains OS data © Crown copyright and database right (2021).

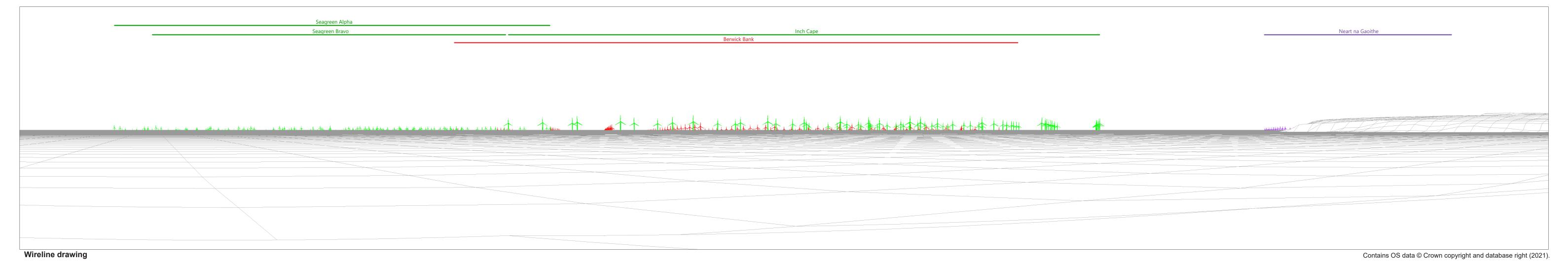
Seagreen Bravo Wireline drawing Contains OS data © Crown copyright and database right (2021).

Location grid reference: 388069 E 783843 N Paper size: 841mm x 297mm (har Direction of view: 155° Corrected print image size: 820mm x 130mm Principal distance: 522mm

Distance: 54.7 km

841mm x 297mm (half A1) Notes:
820mm x 130mm

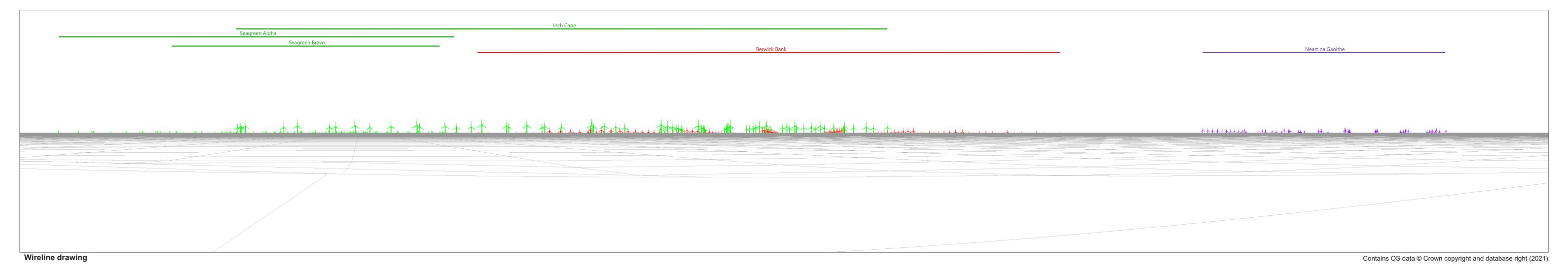
Notes:
- © Crown copyright 2019. All rights reserved. Ordnance Survey licence number 100050155 - 100% Enlargement



Location grid reference: 369171 E 751611 N Paper size: 841mm x 297mm (hard Direction of view: 127° Corrected print image size: 820mm x 130mm Principal distance: 522mm

Distance: 389171 E 751611 N Paper size: 841mm x 297mm (hard Direction of view: 90° (cylindrical projection) Principal distance: 522mm

841mm x 297mm (half A1)

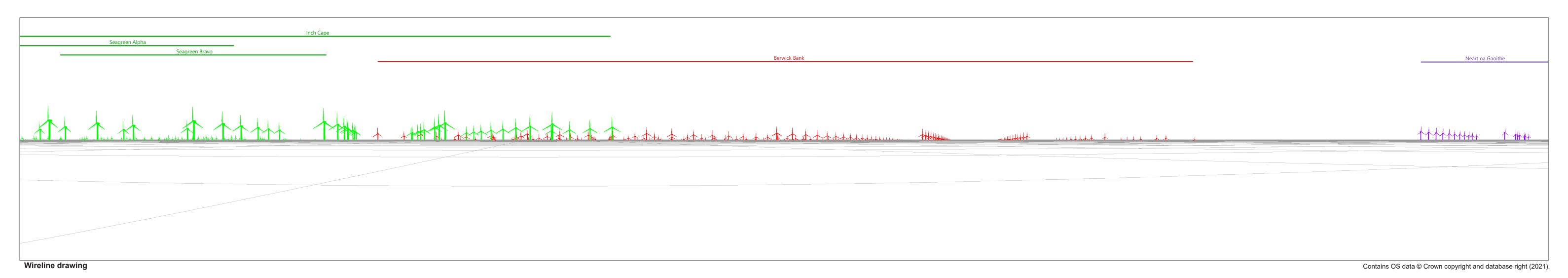


Location grid reference: 363888 E 740248 N Paper size: 841mm x 297mm (har Direction of view: 115° Corrected print image size: 820mm x 130mm Principal distance: 522mm

Distance: 39.3 km 841mm x 297mm (half A1)

Notes:
- © Crown copyright 2019. All rights reserved. Ordnance Survey licence number 100050155

- 100% Enlargement



Horizontal field of view: 90° (cylindrical projection)
Distance: 24.2 km

Paper size: 841mm x 297mm (f. Corrected print image size: 820mm x 130mm Principal distance: 522mm

841mm x 297mm (half A1)

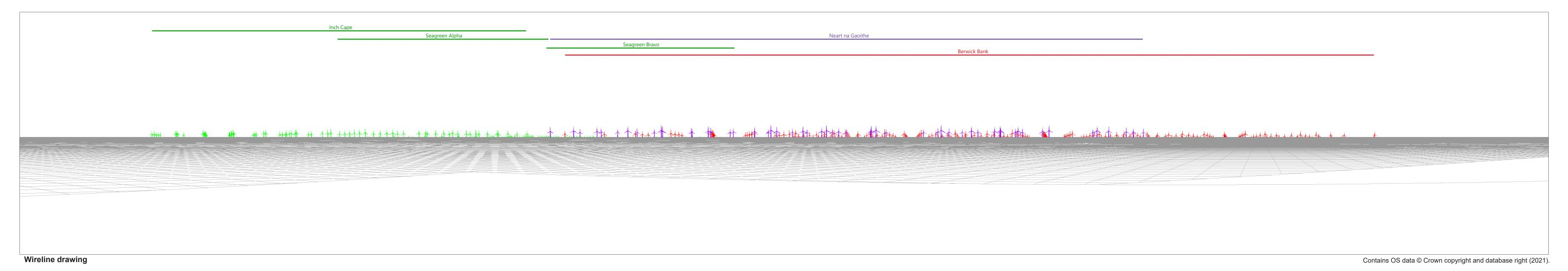
Notes:
- © Crown copyright 2019. All rights reserved. Ordnance Survey licence number 100050155

- 100% Enlargement

Viewpoint D. Bell Rock Lighthouse BERWICK BANK WIND FARM SCOPING REPORT

Contains OS data © Crown copyright and database right (2021).

Location grid reference: 353308 E 701823 N Paper size: 841mm x 297mm (half A1)
Direction of view: 78° Corrected print image size: 820mm x 130mm
Horizontal field of view: 90° (cylindrical projection)
Distance: 50 km



Location grid reference: 365528 E 699377 N
Direction of view: 62°

Direction of view: 62° Corrected print image size: 820mm x 130mm

Horizontal field of view: 90° (cylindrical projection)

Distance: 522mm

841mm x 297mm (half A1)

Notes:
- © Crown copyright 2019. All rights reserved. Ordnance Survey licence number 100050155 - 100% Enlargement

Viewpoint F. Isle of May BERWICK BANK WIND FARM SCOPING REPORT

