

T: +44 (0)300 244 5046 E: <u>ms.marinelicensing@gov.scot</u>

Conservation (Natural Habitats, &c.) Regulations 1994 (as amended)

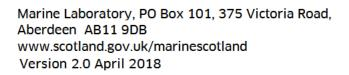
Application for a licence to disturb or injure marine European protected species (EPS) for one of the following purposes

- For preserving public health or public safety
- For an imperative reason of overriding public interest (including those of a social or economic nature and beneficial consequences of primary importance for the environment)
- For preventing the spread of disease
- For preventing serious damage to livestock, foodstuffs for livestock, crops,vegetables, fruit, growing timber or any other form of property, or to fisheries.

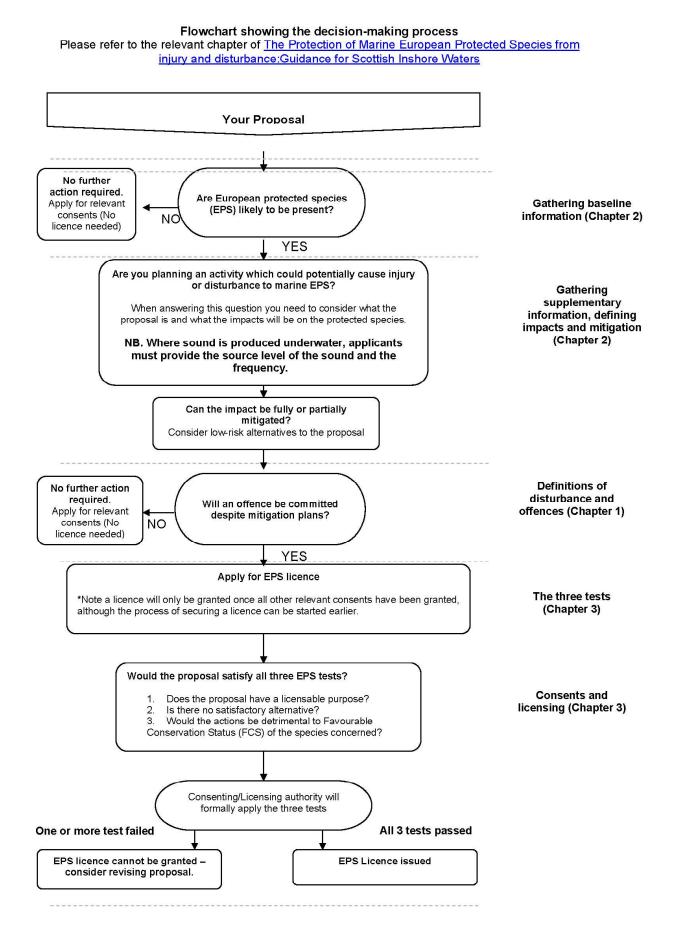
Please use this application form if you wish to undertake works/activities that would affect European protected species in the Scottish inshore marine area (0 – 12nm).

IMPORTANT: Before completing this form, please read these notes carefully

Applicants are advised to read these notes in conjunction with <u>The Protection of Marine European Protected</u> <u>Species from injury and disturbance:Guidance for Scottish Inshore Waters</u>. If further clarification is needed please contact Marine Scotland Licensing Operations Team (MS-LOT) on 0300 244 5046 or email: <u>ms.marinelicensing@gov.scot</u>







Marine Laboratory, 375 Victoria Road, Aberdeen AB11 9DB http://www.gov.scot/Topics/marine/Licensing/marine



Please complete all relevant sections of the form.

Please ensure that you answer questions fully in order to avoid delays.

The completed application should be sent to Marine Scotland Licensing Operations Team (MS-LOT) at the address below or emailed to <u>ms.marinelicensing@gov.scot</u>.

We will not process unsigned application forms.

Please ensure that you provide appropriate information to support your application. Applicants can provide this supporting information in the form of an EPS Risk Asessment. Guidance can be found in <u>The Protection of Marine European Protected Species from injury and disturbance:Guidance for Scottish Inshore</u> <u>Waters.</u> Please contact MS-LOT if you wish to discuss the level of supporting documentation required for your application. Failure to provide sufficient supporting information may delay the consultation and licensing process.

MS-LOT will aim to determine whether a licence should be issued within 6 to 8 weeks of acceptance of a **completed application**. However, please note that for large scale or complex projects, the determination period may be longer.

If you experience any problems filling in this form, please contact MS-LOT.

Please use this application form if you wish to undertake works/activities that would affect European protected species in the Scottish marine area (0 - 12nm).

Please note that European protected species are also protected in the offshore marine environment (between 12 and 200 nautical miles). Species in this area are protected under The Conservation of Offshore Marine Habitats and Species Regulations 2017.

Do not use this form if your application relates to scientific, research, conservation or educational purposes. Please contact Scottish Natural Heritage (SNH Licensing, Great Glen House, Leachkin Road, Inverness IV3 8NW, Telephone 01463 725000, email <u>licensing@snh.gov.uk</u> or visit <u>their website</u>) for a licence application for these purposes. SNH also issues licences for the purposes of marking animals or plants in relation to conservation or introducing them to particular areas for conserving natural habitats, and for protecting zoological or botanical collections.

Before a licence can be granted, it is essential that other relevant licences or consents have been secured for the proposed activity (eg Marine licence).

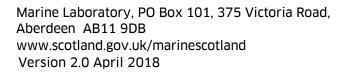
It is the responsibility of the applicant to obtain any other consents or authorisations that may be required.

Part A Section 1 Personal details

Please provide details of the individual, company or partnership you wish to be named on the licence. The licensee is responsible for ensuring compliance with the licence and its conditions. Under the Conservation (Natural Habitats) Regulations 1994 (as amended) it is an offence to fail to comply with the terms and conditions of a licence.

Section 2 Previous applications

Please provide details of any previous relevant licences.





Part B Section 3

Species

Please provide details of the species that will be affected by the work, the number likely to be affected and a description of how this number was determined. This information can be described in detail in your supporting information. You will need to provide detailed proposals (to be included in the 'Supporting information') of all the mitigation work that you plan to carry out which will affect European protected species.

Location

Describe the location of the proposed works. Include a list of the latitude and longitude co-ordinates (WGS84) of the boundary points of the proposed project. WGS84 is the World Geodetic System 1984 and the reference co-ordinate system used for marine licence applications. Co-ordinates taken from GPS equipment should be set to WGS84. Coordinates taken from recent admiralty charts will be on a WGS84 compatible datum. Ordnance survey maps do not use WGS84. In a few cases, (e.g. laying of cables or pipelines) it may only be practicable to supply co-ordinates for the start and end points.

Example: For positions read from charts the format should be as in the example: 55°55.555'N 002°22.222'W (WGS84). The decimal point specifies that decimals of minutes are used and the datum is stated explicitly. If seconds are used then the format should be as in the example: 55°55'44"N 2°22'11"W (WGS84).

It is important that the correct positions, in the correct format, are included with this application, as any errors will result in the application being refused or delayed.

Section 4 Consideration of designated sites

Please provide details of any designated sites affected by your proposals. You are advised to consult Scottish Natural Heritage, or other appropriate regulator, if the work you propose to do affects a Natura site, an MPA or a Site of Special Scientific Interest.

Section 5 Activities to be licensed

Please indicate the activities you intend to undertake that would otherwise be unlawful Provide details of the proposed commencement and completion dates of the activities. **The licence start date** will not be backdated, since to commence a project for which a licence has not been obtained may constitute an offence resulting in appropriate legal action.

It is the licensee's responsibility to apply for any further licences or an extension prior to the expiry of the initial licence.

Section 6 Purpose of the licence application

Please indicate the purpose of the licence application, the first of the legal tests. **Please complete the relevant Annex to provide justification for the licensing purpose.** This is the legal basis of the application.

Section 7 Satisfactory alternatives

Please provide your consideration of why there is no satisfactory alternative. This must include all other options that have been evaluated, the alternative sites that were considered by you and why they were rejected (if no other sites were considered, you must provide the reasons why), as well as all alternative methods of carrying out the work and alternatives dates / timings.

In relation to each alternative considered, please provide an explanation of why you consider it to be satisfactory or unsatisfactory. In respect of any alternative sites please provide the location(s) and details of the alternative site(s), or your views on how the activity/proposal might have been achieved differently, and any other helpful information; e.g., pros and cons of alternative sites, or whether there is likely to be demand for all suitable sites to be used to meet an identified need. Please explain how this conclusion was reached.

Marine Laboratory, PO Box 101, 375 Victoria Road, Aberdeen AB11 9DB www.scotland.gov.uk/marinescotland Version 2.0 April 2018



Section 8 Summary of the planning / licensing position

Detail all consents and licences required for the proposed project and indicate those that you have applied for or received.

Section 9 Noise Monitoring

Under the Marine Strategy Regulations (2010), there is now a requirement to monitor loud, low to mid frequency (10Hz to 10kHz) impulsive noise. This includes use of seismic airguns, other geophysical surveys (<10kHz), pile driving, explosives and certain acoustic deterrent devices. This monitoring requires completion of a form at the application stage (giving details of the proposed work) as well as completion of a 'close-out' form (giving details of the actual dates and locations where the activities occurred). The close-out form should be returned within 12 weeks of completing the 'noisy' activity or, in the case of prolonged activities such as piling for harbour construction or wind farms, at quarterly intervals or after each phase of foundation installation.

These forms are available at: https://mnr.jncc.gov.uk//

Section 10 Privacy notice

This section briefly describes the Scottish Ministers responsibilities in relation to Data Protection based on the requirements of the data protection laws and the Environmental Information (Scotland) Regulations 2004 and the Freedom of Information (Scotland) Act 2002.

Part D Section 11 Declaration and warning

It is important to read the Declaration and Warning sections before signing the application form.

Site visits and compliance checks

It is possible that the licensing authority may undertake a site visit prior to the issue of a licence. The majority of site visits will be arranged several days in advance and will be conducted in the presence of the licensee (or applicant) however there may be occasions when a site visit will be made at short notice.

Licensees should be aware that they may receive a request for a site visit by the licensing authority, or a person authorised by the licensing authority, to assess site conditions against the conditions of the licence. It is essential that if any of the agreed mitigation measures contained in the application and supporting information are changed for any reason, the licensing authority is informed as soon as possible.

The Licensing authority will monitor compliance with licences issued based on the information included in licence reports.

Where to seek further information

Further information can be obtained from Licensing Operations Team at the address below. If your proposal relates to one of the purposes for which SNH is the licensing authority, please contact your local office of SNH.

Licensing Operations Team Marine Scotland 375 Victoria Road Aberdeen T AB11 9DB E

Tel: 0300 244 5046 Email: <u>MS.marinelicensing@gov.scot</u>

Marine Laboratory, PO Box 101, 375 Victoria Road, Aberdeen AB11 9DB www.scotland.gov.uk/marinescotland Version 2.0 April 2018



<u>Disclaimer</u>

While every effort has been made to ensure the information contained in this document is accurate, nothing in this document should be taken to replace the current legislation in force at this time. You are advised to obtain qualified legal advice in relation to your rights and responsibilities under the 1994 Regulations and other legislation.



Part A. The Applicant: Personal details

1

These questions relate to the person who will be the named licensee. The licence can be issued to an individual or a company or a partnership and the licensee will be responsible for ensuring compliance with the licence and the conditions of the licence. Under the Conservation (Natural Habitats) Regulations 1994 (as amended) it is an offence to fail to comply with any condition imposed by a licence.

1. Name of applica	ant						
Title:	Forename(s): Surname:						
Company Name:	British Telecommunications						
Business Title (if Approp	^{priate):} Project Manager						
Address:	BT Centre, 81 Newgate Street, London, EC1A 7AJ						
Tel no. (inc. dialling cod	e):						
Email address:							
2. The Applicant: Previous applications:							
Have you previously he	d a wildlife licence issued in the UK? (please tick as appropriate)						
Yes ✔No─ (If yes, pl	ease complete below, if no, please go to Part B)						
Who issued the licence?	P Marine Scotland Licence Operations Team						
Licence number (most r	ecent licence) EPS/BS-00009318						
Year in which the licenc	e was issued. 2021						
What species were covered by the licence? Harbour porpoise (Phocoena phocoena);bottlenose dolphin (Tursiops truncatus);minke whale (Balaenoptera acutorostrata);Risso's dolphin (Grampus griseus);short beaked common dolphin (Delphinus delphis);killer whale (Orcinus orca);white-beaked dolphin (Lagenorhynchus albirostris);humpback whale (Megaptera novaeangliae)							
What activity was covered by the licence e.g. disturb, injure? Disturb							



Part B. The Application

3. Species

(a) Please indicate which species is / are affected by the proposed works.

Common name(s):	Harbour porpoise Bottinose dophin Short-baaked common dolphin Rileso's Dolphin White beaked dophin White beaked dophin White beaked dophin White beaked dophin White beaked dophin White beaked dophin Harbour (or common) seal Leatherback turlle Loggerhead turlles Kemp's ndisy turlles
Scientific name(s)	Harbour porpoise (Phocoena phocoena), minke whale (Balaenoptera acutorostrata), white-beaked dolphin (Lagenorhynchus albirostris), Risso's dolphin (Grampus griseus), bottlenose dolphin (Tursiops truncatus) and killer whale (Orcinus orca). Other casual species which tend to be seasonal visitors, primarily in summer include short-beaked common dolphin (Delphinus delphis), Atlantic white-sided dolphin (Leucopleurus acutus), long-finned pilot whale (Globicephala melas), sperm whale (Physeter macrocephalus), Sea turtles (Chelonioidea), Atlantic sturgeon (Acipenser oxyrhynchus)
(b) How many i	individual animals will be affected by licensed work?

Injury - none

Disturbance - It is estimated that the total number of individuals disturbed will be minimal due to the transient nature of the animals and the brief nature of the works.

Please provide a description of how this number was calculated / estimated

There is no potential for injury or significant disturbance to EPS in the vicinity of the installation activities.

See Intertek EPS Risk Assessment submitted with this application. Document Reference: P2308_R5284_Rev1

Please see attached coordinate schedule for the location of the proposed activity.

(c) Location of proposed licensed action

Latitude and Longitude co-ordinates (WGS84) defining the extent of the project. Please continue on a separate sheet if necessary.

LA	LATITUDE									LON	IGITU	JDE						
		0							ίN					•				Å
		0							ʻN	1				•				Ŵ
		0							'N					•				ʻW
		0							'N					•				ʻW
		0							'N					•				ʻW
		0							'N					•				W
		0							ʻN					0				W
		0							ʻN					0				W



Provide a brief description of the proposed activity and the methods to be used. Detailed information should be included in your Supporting Information Please provide details of the source levels and frequencies of underwater noise if relevant

BT is proposing to install and operate 16 new telecommunications cables to extend superfast broadband (30 Megabits per second (Mbps) +) coverage in three geographical regions of Scotland; Orkney, Shetland Islands and the Inner Hebrides. These new cables will form part of the Scottish Government's 'Reaching 100%' (R100) programme contracted to BT. Global Marine Group (GMG) has been contracted to supply and install the system. Intertek is GMG's Subconsultant for the preparation of the marine licences. As part of the R100 Project, BT & Global Marine will install 16 new cables in the following geographical areas: Orkney (7 cables), Shetland (5 cables) and Inner Hebrides (4 cables). This EPS application is to cover the licensable activities within Cable Corridor 2.6 Eday to Sanday.

The activities carried out by the Project include vessel movements, cable installation using an installation plough, contingency rock bag placement; and impulsive noise from the USBL positioning equipment for locating subsea equipment. The project EPS risk assessment (See attached document Ref: P2308_R5284_Rev1) has identified a minor risk of disturbance to cetacean from the operation of the USBL equipment up to 1.1km from the sound source. This assessment is highly precautionary.

(e) Briefly state how you will minimise the impact of your proposed work on European protected species. Detailed information should be included in your Supporting Information.

Densities of outlined species within the Project area are generally low, with a seasonal peak for certain species (Minke whale) in the summer months. Installation is planned for the second quarter of 2022, however due to the low vessel speeds and noise emissions, it is unlikely that there will be any significant disturbance to EPS species.

For the USBL operation used for subsea equipment positioning, the sound exposure thresholds given in the NMFS (2018) for impulsive sound have been used.

The thresholds for injury are not exceeded by operation of the USBL equipment and mitigation measures are not required. The sound levels are similar to those of vessel echosounders commonly used on fishing vessels and other maritime activity.

The highly precautionary assessment (Intertek EPS Risk Assessment Document Reference: P2308_R5284_Rev1 submitted with this application), identifies that there is potential for disturbance to marine mammals (if sensitive) up to 1.1km from the USBL sound source. Disturbance distances are only relevant if the cetacean remains within the distances outlined above for a 24 hour period, which is highly unlikely. Disturbance, if it occurs, will not be significant.

4. Consideration of designated sites

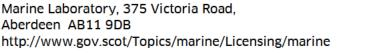
Designated Areas: National Nature Reserves (NNR), Sites of Specific Scientific Interest (SSSI), Special Protection Area (SPA), Special Areas of Conservation (SAC), Ramsar sites, Marine Protected Areas (MPA). Information on designated sites is available on Scottish Natural Heritage website (<u>http://gateway.snh.gov.uk/sitelink/</u>) or from your local SNH office.

(a) Will any part of the proposed activity fall within /or adjacent to an area covered by a designated site eg SSSI, SAC, MPA?

(b) Please give the name of the designated site(s) and either the outcome of your consultations or the reason why you have not consulted (see note 4). Please enclose any relevant correspondence.

The Cable Corridor 2.6 Eday to Sanday does not pass within any protected sites for EPS.

Project meetings with NatureScot have included discussion of the EPS risk assessment and submission of an EPS licence for potential disturbance.





Yes 🗸 No 🗌

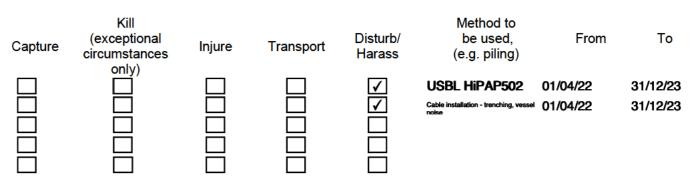
5. Activities to be Licenced

Proposed Methods

(a) Please complete all relevant columns in the table below to indicate the methods you propose to use, the activity involved and the time period in which you propose to use each method. This information will be used when preparing the licence to cover activities that would otherwise be unlawful, and failure to give full details may result in an inappropriate licence being issued.

Activity to be licensed (please tick)

Time period



6. Purposes of the licence application (tick one box only)

A licence can only be issued if 3 specific legal tests are met. The section below relates to the first of these tests. The options shown are taken from the **Conservation (Natural Habitats, &c.) Regulations 1994 (as amended).**

Please indicate which purpose relates to the proposed works

(a) Preserving public health or public safety (we will require evidence that there is a risk to public health or public safety e.g. an imminent risk of flooding) Regulation 44(2)(e)

Complete Annex A

(b) Imperative reasons of overriding public interest (*including those of a social or economic nature and beneficial consequences of primary importance for the environment*) Regulation 44(2)(e)

Complete Annex B

(c) Preventing the spread of disease Regulation 44(2)(f)

Complete Annex C

(d) Preventing serious damage to livestock, foodstuffs for livestock, crops, vegetables, fruit, growing timber or any other form of property, or to fisheries Regulation 44(2)(g).

Complete AnnexD



7. Satisfactory alternatives

This relates to the second of the legal tests which must be satisfied. Please explain why there is no satisfactory alternative to carrying out the proposed work affecting the species. You must describe all possible alternatives which were considered and why they were considered unsuitable. You must also consider the option of not undertaking the work. It is not acceptable to state that 'there is no alternative'.

Alternative landing sites were investigated during the desk top study phase of the Project. The new cables will form part of the Scottish Government's 'Reaching 100%' (R100) programme. The landing points need to be able to incorporate the cable in to the nearest terrestrial infrastructure which limits the landing points for submarine cables. Therefore the alternatives were limited by other constraints within the project. It is vital to know the position of subsea equipment when deployed on the seabed or in the water column. USBL is the means by which the positions of the equipment are known, and in turn allows the subsea equipment to determine with precision the location of the cable on the seabed (for as-laid coordinates, charting, informing other sea users accurately etc).

8. Other Licences / Consents

Please detail below all licences / consents you have applied for or received. Before a licence can be granted, it is essential that other relevant licences or consents have been secured for the proposed activity (eg Marine licence).

Type of Licence / Consent (e.g. Marine Licence, Local Planing Authority, Local Works Licence)	Date Applied for	Reference no.	Date of issue of licence / consent
MS-LOT Marine Licence Application	01/10/21	unknown	pending
EPS Licence application	01/10/21	unknown	pending



9. Noise Monitoring

Please indicate if any of the following noise generating activities will be taking place during the operations:

Use of explosives	Piling	Use of Acoustic Deterrent D	evices [
Survey equipment	operating i	in the range 10 Hz – 10kHz 🗌] -	

If you have ticked any of the above boxes please complete a Proposed Activity form in the Marine Noise Registry at: <u>https://mnr.incc.gov.uk/</u>.

Please note the form must only be completed once for each activity. If you have already completed a form for this activity (eg through the marine licensing process) please give details.

N/A

EPS licence applications will not be accepted until this form has been completed and submitted.



11. Privacy notice

The Scottish Government's Marine Scotland Licensing Operations Team (MS-LOT) has a range of statutory responsibilities including determining applications for licences to disturb or injure marine European protected species (EPS) under the Conservation (Natural Habitats, &c.) Regulations 1994 (as amended) and The Conservation of Offshore Marine Habitats and Species Regulations 2017 and Basking shark licences under the Wildlife and Countryside Act 1981 (as amended).

MS-LOT will, where necessary, process personal information including: names, addresses, email addresses and telephone numbers to determine a licence application. Personal information will be stored securely in the Scottish Government's official corporate record.

A full privacy notice can be found at: <u>http://www.gov.scot/Topics/marine/Licensing/marine/PrivacyNotice</u>. If you are unable to access this, or you have any queries or concerns about how your personal information will be handled, contact MS-LOT at: Marine Scotland - Licensing Operations Team, Marine Laboratory, 375 Victoria Road, Aberdeen, AB11 9DB. Email: <u>ms.marinelicensing@gov.scot</u>

Have you remembered to enclose Supporting Information with your application, as described in the accompanying guidance? Please check

Completed Application form	\checkmark
Completed Annex	\checkmark
Map / Chart	\checkmark
Correct co-ordinates	\checkmark
Additional information / EPS risk assessment	\checkmark





Part C. Declarations

11. I have read and understand the guidance provided in this application form. I declare that the particulars given are correct to the best of my knowledge and belief, and I apply for a licence in accordance with these particulars.

I authorise employees or representatives of the Scottish Ministers to enter the site which is subject to this application for the purpose of monitoring and inspecting the permitted works.

Warning

Under the Conservation (Natural Habitats, &c.) Regulations 1994 (as amended) it is an offence to fail to comply with the conditions imposed by a licence. The licensee is responsible for ensuring compliance with the licence.

The Scottish Ministers can modify or revoke a licence at any time, provided there are good reasons. Any licence that may be issued is likely to be revoked immediately if it is discovered that false information was provided and resulted in the issue of a licence.

Under the Conservation (Natural Habitats, &c.) Regulations 1994, any person who in order to obtain a licence knowingly or recklessly makes a statement or representation, or furnishes a document or information which is false in a material particular, shall be guilty of an offence and may be liable to criminal prosecution. Any person found guilty of such offences is liable on summary conviction to imprisonment for a term not exceeding six months or to a fine not exceeding level 5 on the standard scale (currently £5,000), or to both imprisonment and a fine.

Note: Previous convictions for wildlife offences will be taken into account and in some cases may mean that the Scottish Ministers do not consider it appropriate to grant a licence.

Signature of the Applicant	Da	^{te} 01/10/21
(The person named at part 1)		
Name in BLOCK LETTERS		

Note - If signing on behalf of a company, please append you signature with "on behalf of Company Name".

The completed application should be signed and sent to Marine Scotland Licensing Operations Team (MS-LOT) at the address below or emailed to <u>MS.Marinelicensing@gov.scot</u>

Please remember to include all supporting information.

Licensing Operations Team Marine Scotland EPS Division 375 Victoria Road Aberdeen AB11 9DB

Disclaimer

While every effort has been made to ensure the information contained in this document is accurate, nothing in this document should be taken to replace the current legislation in force at this time. You are advised to obtain qualified legal advice in relation to your rights and responsibilities under the 1994 Regulations and other legislation.

Marine Laboratory, 375 Victoria Road, Aberdeen AB11 9DB http://www.gov.scot/Topics/marine/Licensing/marine



<u>Annex A</u>

Only to be completed if you selected for Preserving public health or public safety in Question 6 of the application form

Please complete all questions

Give details of the risk to public health or safety

How has the risk been identified. Please give details of any expert advice received.

How will the proposed activity address the identified risk



Annex B

Only to be completed if you selected for *Imperative reasons* of overriding public interest (including those of a social or economic nature and beneficial consequences of primary importance for the environment) in Question 6 of the application form

Please complete all questions

What benefits will be provided by the proposed activity? Give details and indicate if they are social, economic or environmental. Please indicate if the benefits are short or long term.

The installation of the telecommunications cable is critical to the telecommunications infrastructure and the current provision is very poor.

What public interest will be served? Who will benefit from the proposed activity? Does the proposed activity address a need?

The public will benefit from a maintained and improved telecommunications infrastructure.

Why is it imperative the proposed activity goes ahead?

It is imperative that the cable replacement goes ahead as part of the Scotgov project to extend superfast broadband to 100% of users.

Does the proposed activity support any local regional or national policies? Please give details. Are you fulfilling a statutory role?

The NMP details 21 general policies that are applicable to all future developments and uses within Scottish waters. The key policies relevant to this Project include, but are not limited to, the key topic areas of the MEA. These general policies are supplemented by sector-specific policies, enabling policies and objectives to be targeted at particular industries. With regards to this Project, the most relevant sectoral policy sections have been set out in the Section 1.4.1 of the Marine Environmental Appraisal (Report number: P2308_R5391_Rev0.pdf).



<u>Annex C</u>

Only to be completed if you selected for *Preventing the spread of disease* in Question 6 of the application form

Please complete all questions

What disease(s) is / are at risk of being spread if the proposed activity does not go ahead? Please give details of any expert advice received.

How will the proposed activity prevent the spread of disease? Please give details of any expert advice received.



<u>Annex D</u>

Only to be completed if you selected for *Preventing serious damage to livestock, foodstuffs for livestock, crops, vegetables, fruit, growing timber or any other form of property, or to fisheries* in Question 6 of the application form.

Please complete all questions

What serious damage has occurred or will occur if the proposed activity does not go ahead. Please give details of any expert advice received.

How will the proposed activity prevent serious damage? Please give details of any expert advice received.



R100 EPS Licence Application

Conservation (Natural Habitats, &c.) Regulations 1994 (as amended) Application for a licence to disturb or injure marine European protected species (EPS)

Signature of applicant on behalf of British Telecommunications plc:

(Agent).....

Date: 01/10/2021