



Project

Neart na Gaoithe

Map Title

VP10 - Tentsmuir Viewpoint Overview Map

Drawing Number

Figure 14.24.1

Legend

Viewpoint location 350325 724227 Easting: Northing:

Horizontal field of view 90°

Horizontal field of view 53.5°

Map Details

Scale: 1:35,000

56

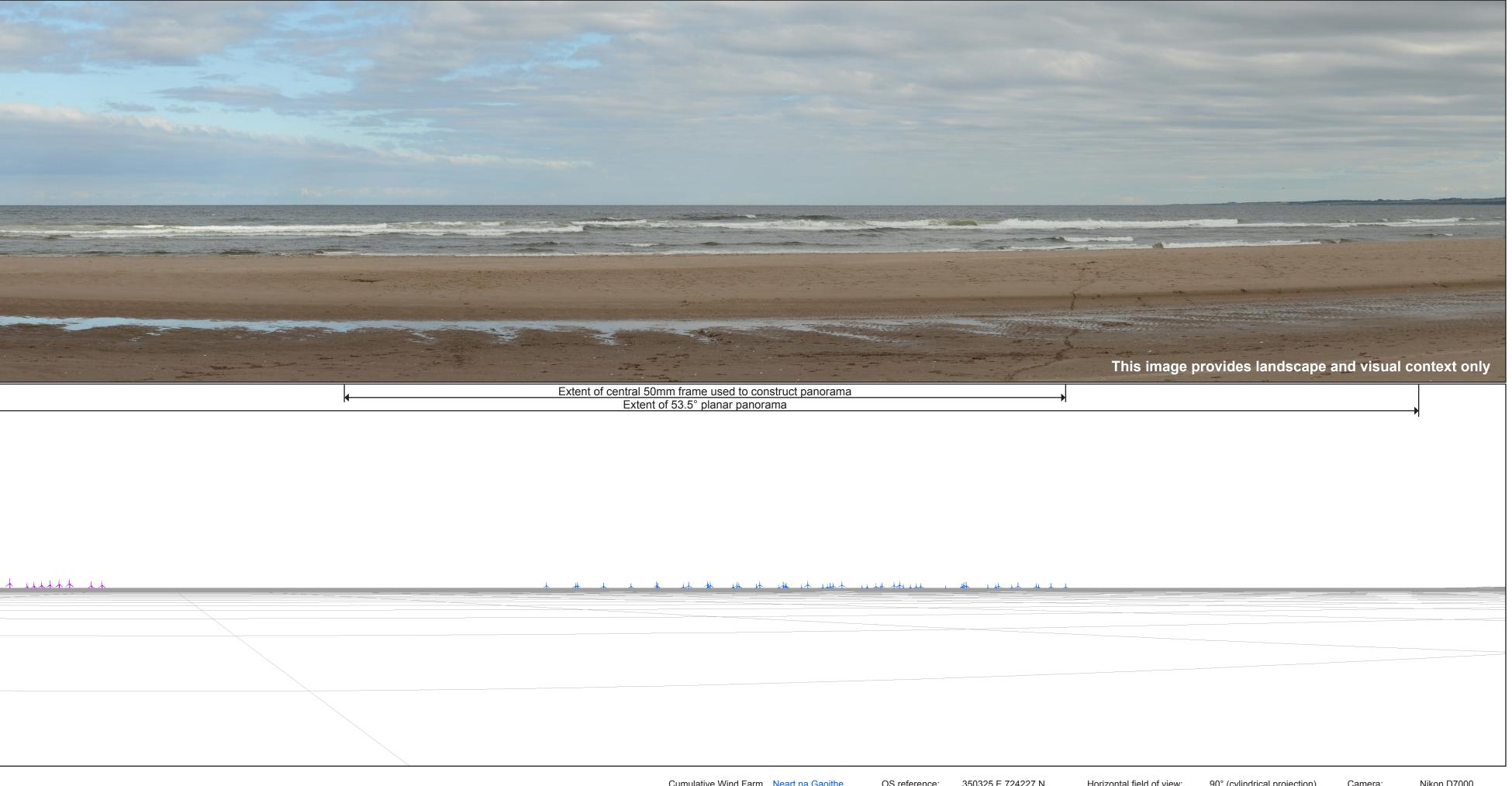
Reference: British National Grid

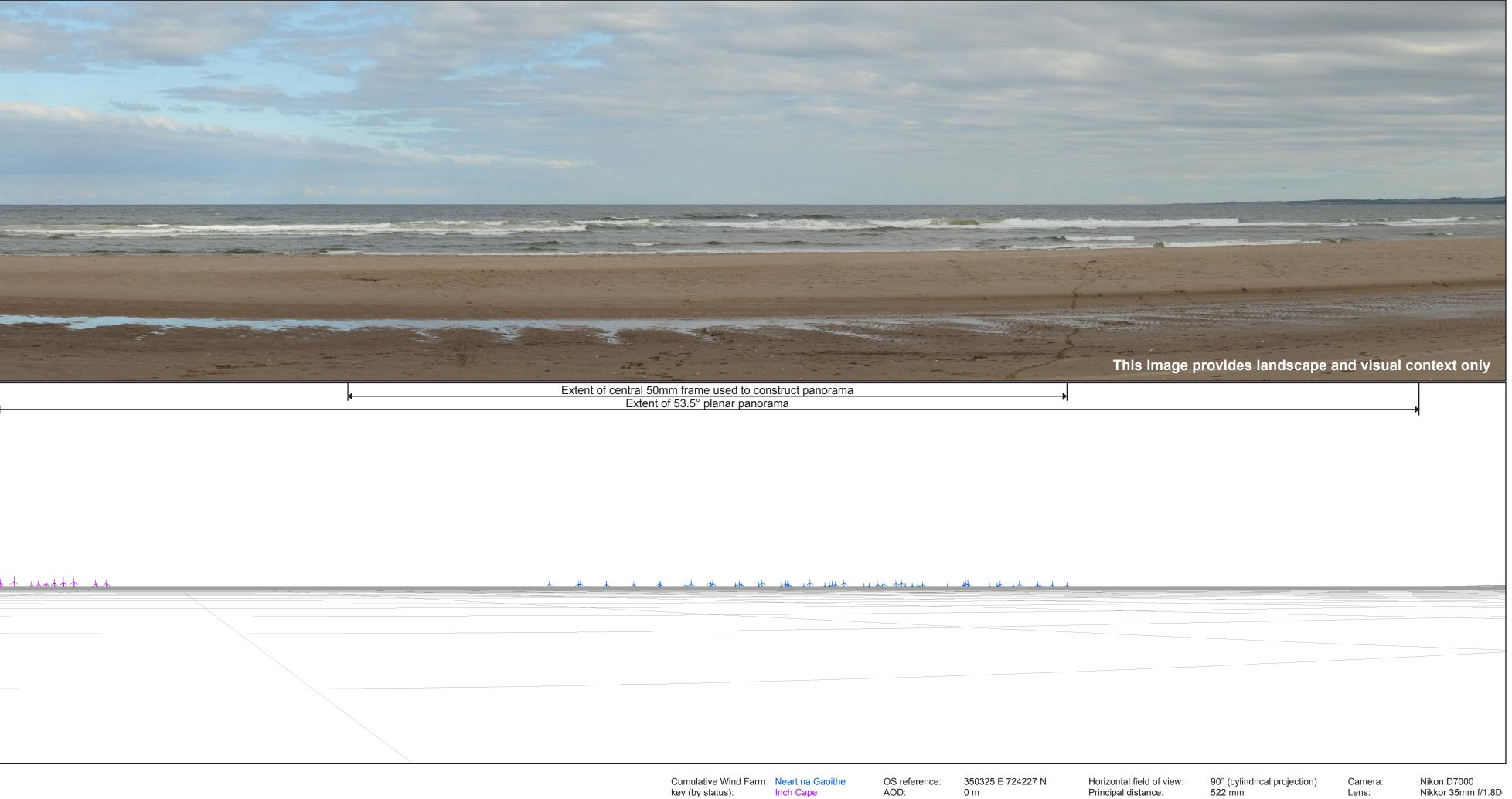
Date: 12 December 2017

File Ref: FIG14-X_7098_r1_VPoverview_A3L

0	0.55	1.1	 1.65 km				
Credit	S						
Copyright © Mainstream Renewable Power Limited, 2017. Map produced by LUC Not to be copied, reproduced, or otherwise distributed without							
Other C	ly written permissic redits - © Crown co 017 Ordnance Surv	opyright and dat		JUC			

. the the the the	h d A h	





Seagreen

OS reference: 350325 E 724227 N AOD: 0 m Direction of view: 95° Nearest turbine: 32.0 km

Horizontal field of view:90° (cylindrical projection)Principal distance:522 mmPaper size:841 x 297 mm (half A1)Correct printed image size:820 x 260 mm

Camera:Nikon D7000Lens:Nikkor 35mm f/1.8DCamera height:1.5 m AGLDate and time:22/07/2011 16:25




Figure: 14.24.3 Viewpoint 10: Tentsmuir

the the state of t

View flat at a comfortable arm's length

OS reference: 350325 E 724227 N AOD: 0 m Direction of view: 110° Nearest turbine: 32.0 km

Horizontal field of view:53.5° (planar projection)Principal distance:812.5 mmPaper size:841 x 297 mm (half A1)Correct printed image size:820 x 260 mm

Camera:Nikon D7000Lens:Nikkor 35mm f/1.8DCamera height:1.5 m AGLDate and time:22/07/2011 16:25



Figure: 14.24.4 Viewpoint 10: Tentsmuir

OS reference: 350325 E 724227 N AOD: 0 m Direction of view: 110° Nearest turbine: 32.0 km

Horizontal field of view:53.5° (planar projection)Principal distance:812.5 mmPaper size:841 x 297 mm (half A1)Correct printed image size:820 x 260 mm

Camera:Nikon D7000Lens:Nikkor 35mm f/1.8DCamera height:1.5 m AGLDate and time:22/07/2011 16:25